CANOPY COVERAGE ASSESSMENT Works

Stage G3, Viewpoint Project Date Monday, 22 April 2024 PLOT Drawing PLA544-L01-L04_Revision TP2

Road	Boldiston Crescent				
Code	Tree Species	Quantity	Radius (m)	Canopy Area (m2)	TOTAL CANOPY
AFL	Agonis flexuosa	34	3	28	961
				Total	961
				Road Reserve Area	3226
		Canopy Coverage for		Boldiston Crescent	30%

Code	Tree Species	Quantity	Radius (m)	Canopy Area (m2)	TOTAL CANOPY
ACE	Acer campestre 'Elsrijk'	12	3	28	314
				Total	314
				Road Reserve Area	1222
Canopy Coverage for			Swift Way	26%	

Road **Denbow Street**

Code	Tree Species	Quantity	Radius (m)	Canopy Area (m2)	TOTAL CANOPY
PCH	Pistacia chinensis	2	3	28	57
			•	Total	57
				Road Reserve Area	323

Canopy Coverage for	Denbow Street	18%
	Road Reserve Area	323

Goldsworthy Street Road

Code	Tree Species	Quantity	Radius (m)	Canopy Area (m2)	TOTAL CANOPY
ELC	Eucalyptus leucoxylon subsp. connata	2	4	50	101
				Total	101
					175
	Canopy Coverage for			Goldsworthy Street	57%

Stage Total

CITY OF GREATER BENDIGO

29%

Approved Landscape Plan

Planning Permit:DS/903/2020 Date:14/05/2024 Approved By: Jane Marriott

Drawing PLA544-L01 Contents, Context Plan and Plant Schedule PLA544-L02 Street Landscape Plan 1 PLA544-L03 Street Landscape Plan 2 PLA544-L04 Tree Planting Detail

Plant Schedule.

Code	Botanical Name	Common Name	Planting Size	Quantity	
ACE	Acer campestre 'Elsrijk'	Elsrijk Hedge Maple	45 ltr container, min. 2.2m high	12	
AFL	Agonis flexuosa	Willow Myrtle	45 ltr container, min. 2.2m high	34 REVI	SION TF
ELC	Eucalyptus leucoxylon subsp. connata	Yellow Gum	45 ltr container, min. 2.2m high	2	
РСН	Pistacia chinensis	Chinese Pistacio	45 ltr container, min. 2.2m high	2	





Stage G3, Viewpoint - Context Plan (nts).

TP2	Town Planning Approval	AD	22.04.24
В	Revisions re: NBN plan	AD	14.03.24
A	Lots 739 to 749 - layout revisions	AD	04.03.24
TP1	Town Planning Approval	AD	06.10.23
P2	Revisions re: NBN plans & CoGB review	AD	03.11.22
P1	Preliminary Issue for Client Review	AD	17.10.22
Revision	Description	Initials	Date
		/ ^ 1	ICCUL
Status	APPRO	AL	1990E

Notes

PLANNING PERMIT NUMBER - DS/903/2020

1. All dimensions to be checked on site before commencing work

All measurements are in metres, unless otherwise shown. 2. The locations of underground services and light poles are

indicative only - refer to electrical plans for electrical and service offsets.

 The location and depth of services shall be verified on site prior to the commencement of works. The Contractor shall be liable for any damage to services during the landscape works.
 Standard Street Tree Offsets.

- It is assumed that all Underground Cable in close proximity to the 'tree zone' * (5m diameter x 600mm depth) shall be within conduits or have cover slabs to provide a higher level of infrastructure protection. (*Refer 12.0 *Distribution Construction Standard Underground Trenching GA211*⁺ by Citypower and Powercor).
 2.5m from underground electrical cable joints and tees.
- 2.5m from underground electrical cable joints and tees.
 Minimum setback of 2.0m to service assets including pits and conduit crossings.
- Minimum setback of 1.0m to domestic service tapping points and 2.0m to stormwater outlets.
- Minimum setback of 1.5m to footpath crossings and 3.0m to driveways where they are existing or known
- driveways where they are existing or known.
 Minimum setback of 3.0m to fire hydrants.
- Minimum setback of 4.0m to light poles.
- 5. Proposed Street Trees.
 Where possible trees are planted to a
- Where possible, trees are planted to allow a driveway within 7.0m from the Title Boundary.
 Tree position in front of left more change alightly due to
- Tree position in front of lots may change slightly due to 'actual' location of services, and constructed driveway crossings.
- Setback from intersection (kerb) shall be a minimum of 10m (at residential intersections of 50km/h) in accordance Landscape Design Guidelines for Subdivisions (LDG)
- Following City of Greater Bendigo approval of these landscape plans any variation to the number or species of street trees requires approval by CoGB representative.
 Existing Trees and Vegetation. The Contractor shall confirm and

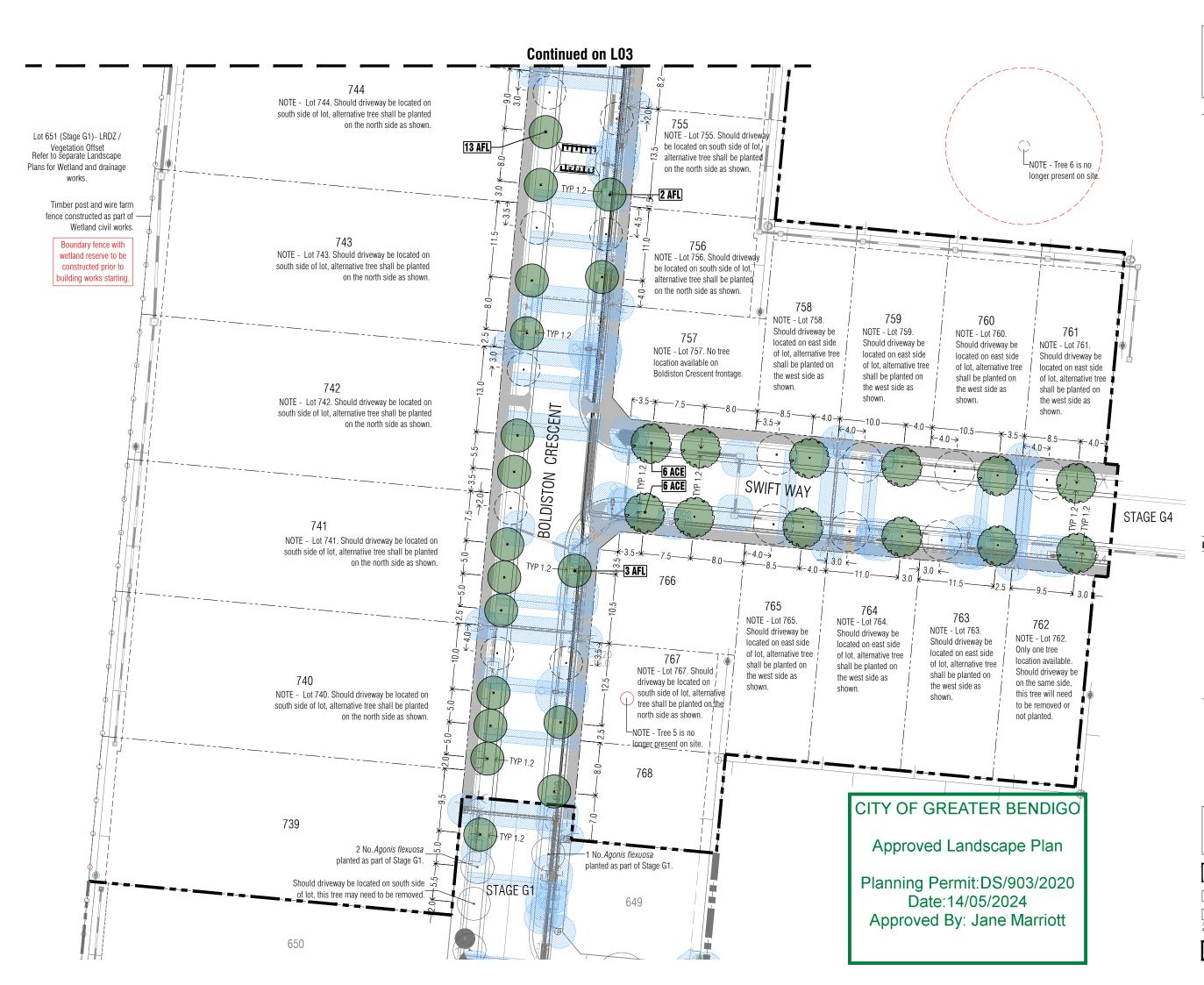
b. Existing frees and vegetation. The contractor shall continn an protect any existing vegetation during landscape works in accordance with the Planning Permit, DWELP and Council requirements and any other agreements.

7. Planting. All trees, shrubs and groundcovers shall be planted in accordance with the LDGS, unless otherwise specified.

8. Mulch. Mulch shall be recycled hardwood (or similar approved) in general accordance with the LDG unless otherwise specified. 9. Grass Seeding. Reseed nature strips and other grassed areas where there has been disturbance due to landscape works with a proprietary grass seed mix in accordance with the LDG.







TP2	Town Planning Approval	AD	22.04.24
В	Revisions re: NBN plan	AD	14.03.24
Α	Lots 739 to 749 - layout revisions	AD	04.03.24
TP1	Town Planning Approval	AD	06.10.23
P2	Revisions re: NBN plans & CoGB review	AD	03.11.22
P1	Preliminary Issue for Client Review	AD	17.10.22
Revision	Description	Initials	Date
	APPROV		ICCIIE
Status	AFFNUV	AL	1330E

Notes

PLANNING PERMIT NUMBER - DS/903/2020

- 1. All dimensions to be checked on site before commencing work
- All measurements are in metres, unless otherwise shown
- 2. The locations of underground services and light poles are indicative only - refer to electrical plans for electrical and service

offsets. 3. The location and depth of services shall be verified on site prior

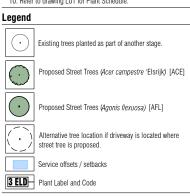
to the commencement of works. The Contractor shall be liable for any damage to services during the landscape works. 4 Standard Street Tree Offsets

- It is assumed that all Underground Cable in close proximity to the 'tree zone' * (5m diameter x 600mm depth) shall be within conduits or have cover slabs to provide a higher level of infrastructure protection. (*Refer 12.0 'Distribution Construction Standard Underground Trenching GA211' by Citypower and Powercor). 2.5m from underground electrical cable joints and tees.
- Minimum setback of 2.0m to service assets including pits and conduit crossing:
- . Minimum setback of 1.0m to domestic service tapping points and 2.0m to stormwater outlets.
- Minimum setback of 1.5m to footpath crossings and 3.0m to
- driveways where they are existing or known. Minimum setback of 3.0m to fire hydrants.
- Minimum setback of 4.0m to light poles.
- 5. Proposed Street Trees.
- Where possible, trees are planted to allow a driveway within 7.0m from the Title Boundary.
- Tree position in front of lots may change slightly due to 'actual' location of services, and constructed driveway
- Setback from intersection (kerb) shall be a minimum of 10m (at residential intersections of 50km/h) in accordance Landscape Design Guidelines for Subdivisions (LDG)
- Following City of Greater Bendigo approval of these landscape plans any variation to the number or species of street trees requires approval by CoGB representative. 6. Existing Trees and Vegetation. The Contractor shall confirm and

protect any existing vegetation during landscape works in accordance with the Planning Permit, DWELP and Council requirements and any other agreements.

7. Planting. All trees, shrubs and groundcovers shall be planted in accordance with the LDGS, unless otherwise specified.

 Mulch. Mulch shall be recycled hardwood (or similar approved) in general accordance with the LDG unless otherwise specified. Grass Seeding. Reseed nature strips and other grassed areas where there has been disturbance due to landscape works with a proprietary grass seed mix in accordance with the LDG. 10. Refer to drawing L01 for Plant Schedule.

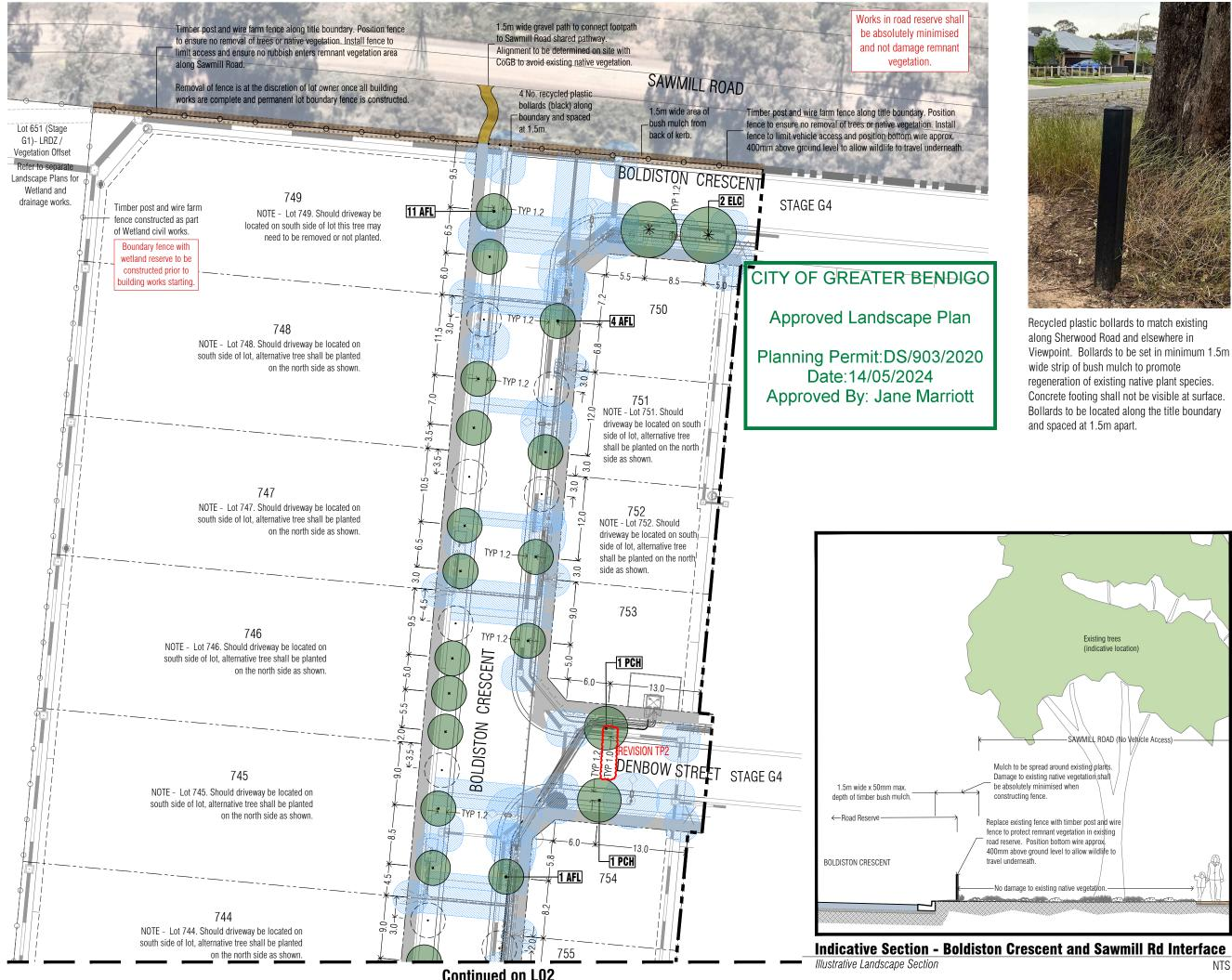




Viewpoint - Stage G3 Huntly, Bendigo

Street Landscape Plan 1





Continued on LO2

TP2	Town Planning Approval	AD	22.04.24
В	Revisions re: NBN plan	AD	14.03.24
A	Lots 739 to 749 - layout revisions	AD	04.03.24
TP1	Town Planning Approval	AD	06.10.23
P2	Revisions re: NBN plans & CoGB review	AD	03.11.22
P1	Preliminary Issue for Client Review	AD	17.10.22
Revision	Description	Initials	Date
	APPROV		ICCIIE
Status	AFFNUV	AL	IJJUE

Notes

PLANNING PERMIT NUMBER - DS/903/2020

- 1. All dimensions to be checked on site before commencing work
- All measurements are in metres, unless otherwise shown

2. The locations of underground services and light poles are indicative only - refer to electrical plans for electrical and service offsets.


3. The location and depth of services shall be verified on site prior to the commencement of works. The Contractor shall be liable for any damage to services during the landscape works.

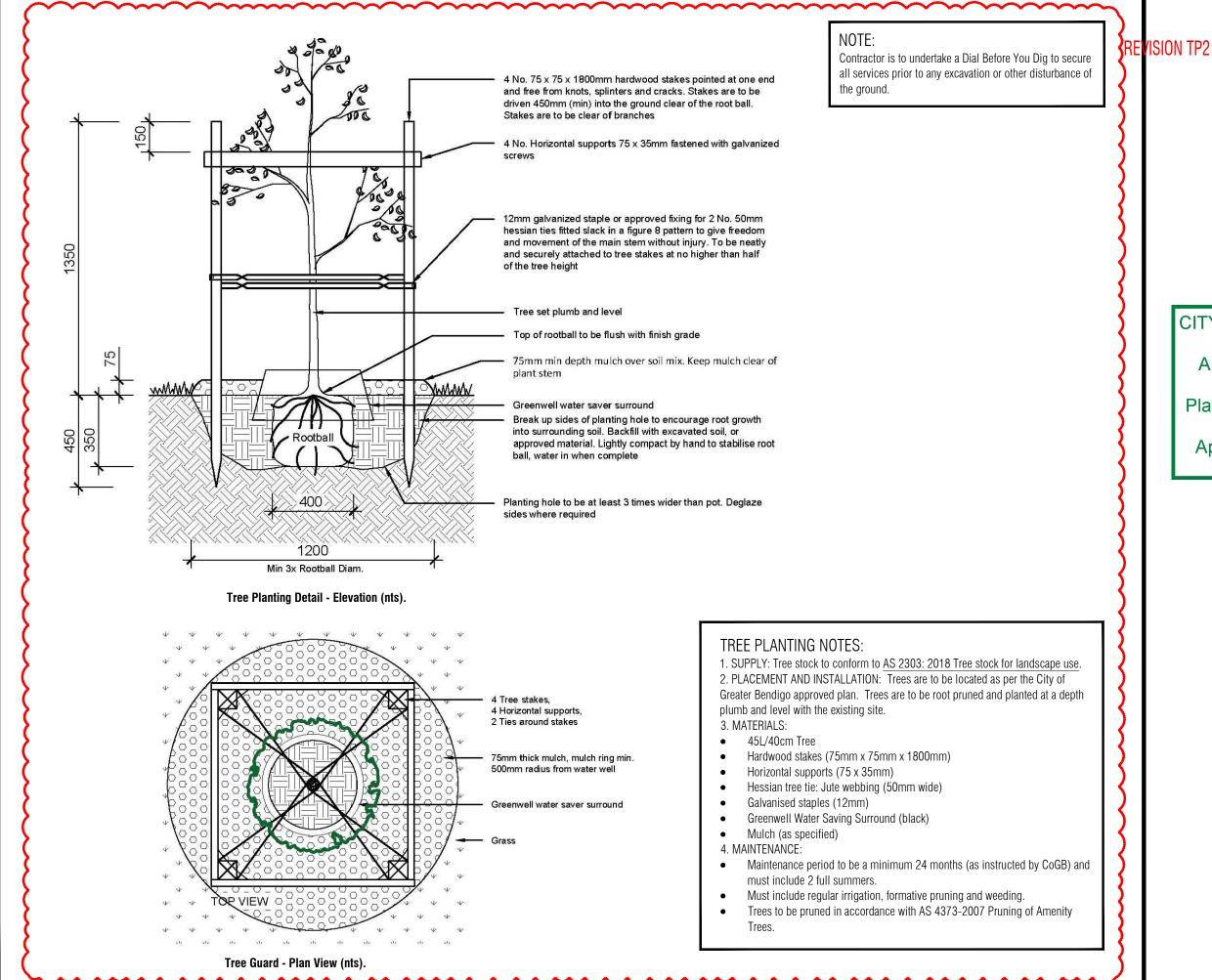
- 4 Standard Street Tree Offsets
- It is assumed that all Underground Cable in close proximity to the 'tree zone' * (5m diameter x 600mm depth) shall be within conduits or have cover slabs to provide a higher level of infrastructure protection. (*Refer 12.0 'Distribution Construction Standard Underground Trenching GA211' by Citypower and Powercor). 2.5m from underground electrical cable joints and tees.
- Minimum setback of 2.0m to service assets including pits and conduit crossings
- Minimum setback of 1.0m to domestic service tapping
- points and 2.0m to stormwater outlets. Minimum setback of 1.5m to footpath crossings and 3.0m to
- driveways where they are existing or known
- Minimum setback of 3.0m to fire hydrants. Minimum setback of 4.0m to light poles.
- 5. Proposed Street Trees.
- Where possible, trees are planted to allow a driveway within 7.0m from the Title Boundary.
- Tree position in front of lots may change slightly due to 'actual' location of services, and constructed driveway
- Setback from intersection (kerb) shall be a minimum of 10m (at residential intersections of 50km/h) in accordance Landscape Design Guidelines for Subdivisions (LDG)
- Following City of Greater Bendigo approval of these landscape plans any variation to the number or species of street trees requires approval by CoGB representative 6. Existing Trees and Vegetation. The Contractor shall confirm and

protect any existing vegetation during landscape works in accordance with the Planning Permit, DWELP and Council requirements and any other agreements.

7. Planting. All trees, shrubs and groundcovers shall be planted in accordance with the LDGS, unless otherwise specified. 8. Mulch. Mulch shall be recycled hardwood (or similar approved) in general accordance with the LDG unless otherwise specified. Grass Seeding. Reseed nature strips and other grassed areas where there has been disturbance due to landscape works with a

proprietary grass seed mix in accordance with the LDG. 10. Refer to drawing L01 for Plant Schedule.





City of Greater Bendigo Standard Tree Planting Detail - Subdivision Nature Strips (nts).

TP2	Town Planning Approval	AD	22.04.24
В	Revisions re: NBN plan	AD	14.03.24
Α	Lots 739 to 749 - layout revisions	AD	04.03.24
TP1	Town Planning Approval	AD	06.10.23
P2	Revisions re: NBN plans & CoGB review	AD	03.11.22
P1	Preliminary Issue for Client Review	AD	17.10.22
Revision	Description	Initials	Date
	APPROV	A 1	ICCIIE
Status	APPRUV	AL	133UE

Notes

PLANNING PERMIT NUMBER - DS/903/2020

1. All dimensions to be checked on site before commencing work All measurements are in metres, unless otherwise shown.

The locations of underground services and light poles are

indicative only - refer to electrical plans for electrical and service offsets.

 The location and depth of services shall be verified on site prior to the commencement of works. The Contractor shall be liable for any damage to services during the landscape works.

CITY OF GREATER BENDIGO

Approved Landscape Plan

Planning Permit:DS/903/2020 Date:14/05/2024 Approved By: Jane Marriott



Contego Viewpoint - Stage G3 Huntly, Bendigo Dewing Tite Tree Planting Detail

Scale (A1) Scale (A3) Sheet

 Name
 Name
 A of 4

 NA
 Inst dresign is protected by copyright @ PLOT Landscap
 Architects Pty Ltd, www.plotta.com.au

 Drawing Number
 Drawing Number
 Reference
 Reference

PLA544-L04

TP2